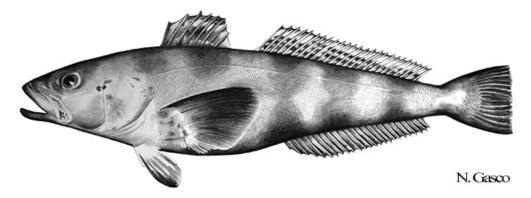
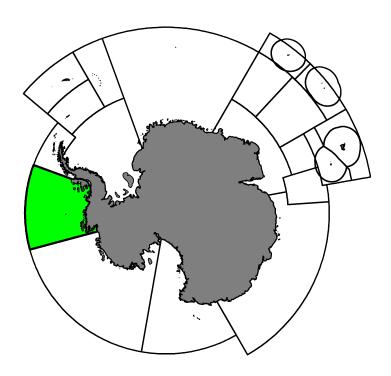
Fishery Summary 2020: $Dissostichus\ mawsoni$ in Subarea 88.3

CCAMLR Secretariat

16 March 2021

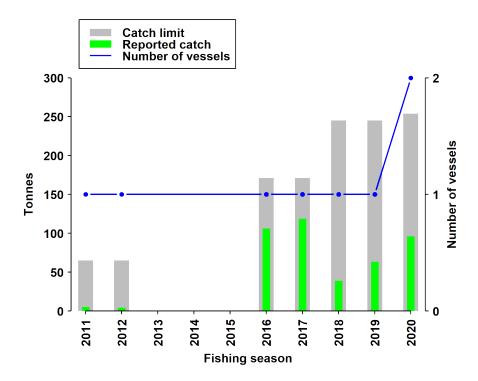


Antarctic Toothfish, Dissostichus mawsoni Norman, 1937.



Map of the management areas within the CAMLR Convention Area. Subarea 88.3 is shaded in green.

Catch history



Catch and effort history in Subarea 88.3.

Summary table

Stock Status	Data limited
Type of Fishery	Research only
Fishing gear	Demersal longlines
Conservation Measure specific to this Summary	CM 23-05

Additional Conservation Measures

In addition to Conservation Measures that apply to all Areas and all Species, the following Conservation Measures address wider environmental considerations in this fishery:

Description	Species	Area	Conservation Measure
Interim measure for bottom fishing activities subject to Conservation Measure 22-06 encountering potential vulnerable marine ecosystems in the Convention Area	All Species	All Areas	CM 22-07
Monthly Fine-Scale Biological Data Reporting System for Trawl, Longline and Pot Fisheries	All Species	All Areas	CM 23-05
The application of conservation measures to scientific research	All Species	All Areas	CM 24-01
Longline weighting for seabird conservation	All Species	All Areas	CM 24-02
Fishing for research purposes pursuant to Conservation Measure 24-01	All Species	All Areas	CM 24-05
Minimisation of the incidental mortality of seabirds in the course of longline fishing or longline fishing research in the Convention Area	All Species	All Areas	CM 25-02
Prohibition of directed fishing	All Species	Division 58.4.4a, Division 58.4.4b, Division 58.5.1, Division 58.5.2, Subarea 48.1, Subarea 48.2, Subarea 48.3, Subarea 88.2, Subarea 88.3, Subarea 58.6, Subarea 58.7	CM 32-02
General measures for exploratory fisheries for Dissostichus spp. in the Convention Area in the $2018/19$ season	Dissostichus spp	All Areas	CM 41-01

Additional Resources

• Fishery Report: pdf, html

• Management approach: pdf, html

• Fisheries Documents Browser